

# TOD Pilot: Station Area Frameworks

Springfield - Main Street Corridor

August 25, 2020



Alexander Traversa
Planner III – Environment,
Sustainability & TOD



Joshua Turner Lead Urban Designer





#### **During the Meeting**

Type in comments in the box by

the screen throughout the

meeting.

### Study Team Members will integrate feedback through real-time

#### Email to the address listed by the meeting screen.

#### **Presentation**

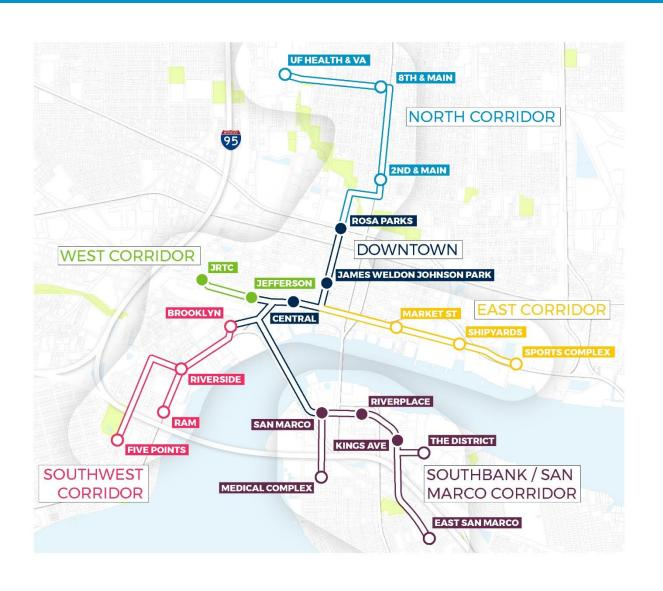
sketching during the Framework Discussion.

"What type of development would you like to see in your neighborhood?"

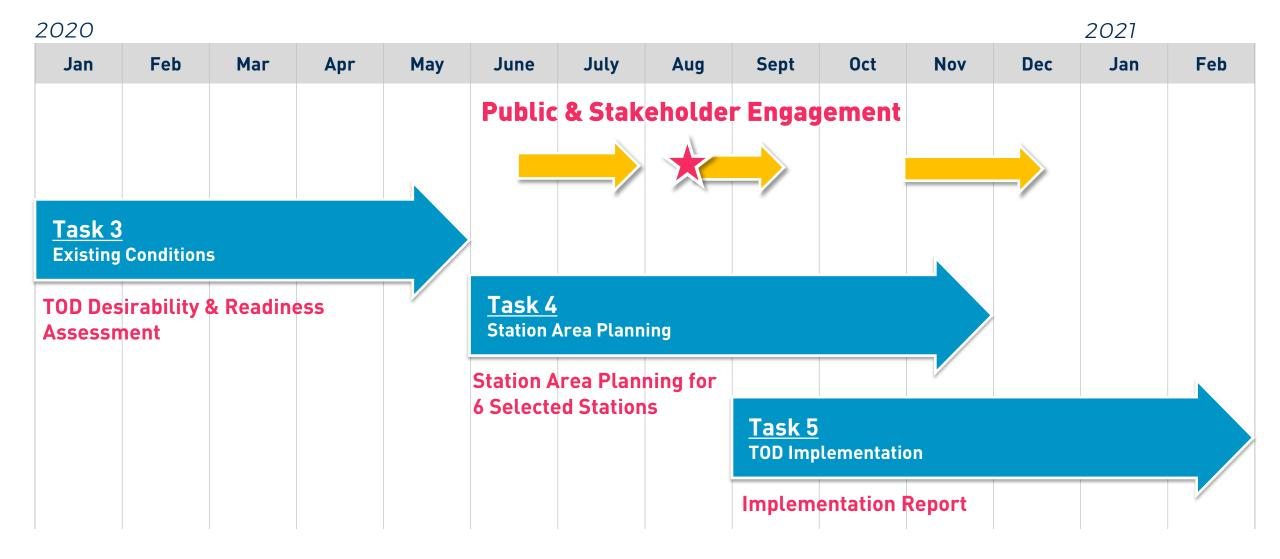
#### After the Meeting

Visit <a href="http://u2ctod.jtafla.com/">http://u2ctod.jtafla.com/</a> and take the survey.

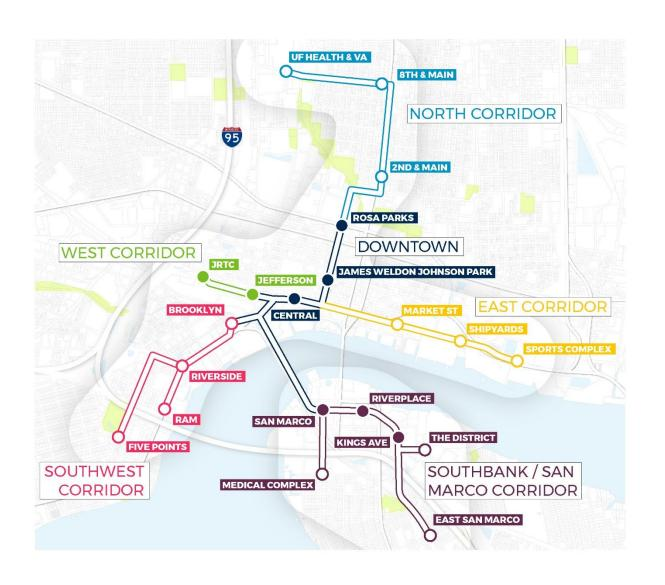
You can also submit questions and comments on the study website Contact page.



- Introduction
- Where We Are
- Project Overview
- TOD Frameworks
- Framework Discussion
- Next Steps



### **U<sup>2</sup>C Program Overview**

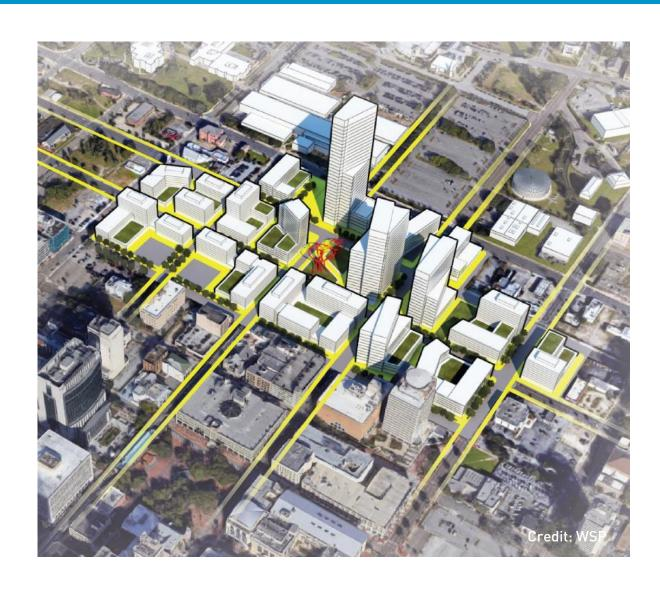


#### **Ultimate Urban Circulator (U2C)**

- Expands System to 10 miles
- Connects to neighborhoods and redevelopment areas
- Leverages multiple public investments for transit-oriented development
- Creates autonomous transportation network.



### **Transit-Oriented Development**



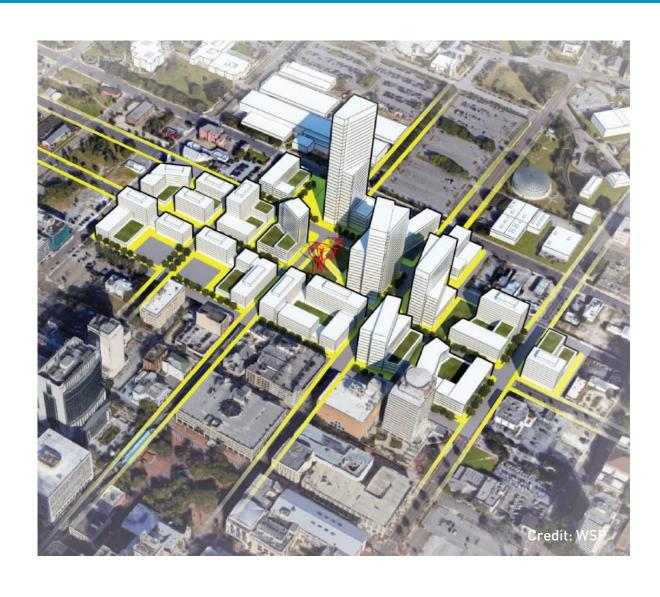
#### What is TOD?

"Transit-oriented development, or TOD, is a type of community development that includes a mixture of housing, office, retail and/or other amenities integrated into a walkable neighborhood and located within a half-mile of quality public transportation."

-Reconnecting America



### **Transit-Oriented Development**



Mission: To improve Northeast Florida's economy, environment and quality of life by providing safe, reliable, efficient and sustainable multimodal transportation services and facilities.

- Improve Mobility
- Create Economic Opportunity
- Enhance Community and Sustainability
- Provide Financial Sustainability

## TOD FRAMEWORKS





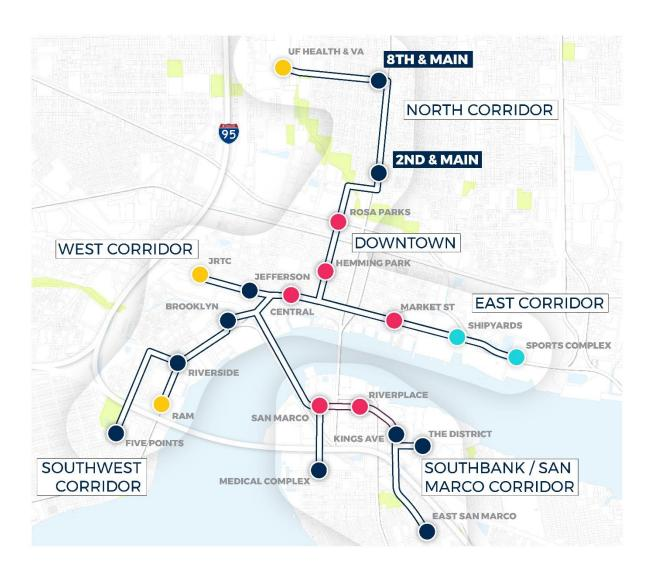


# 2<sup>nd</sup> – 8<sup>th</sup> & Main Street Stations





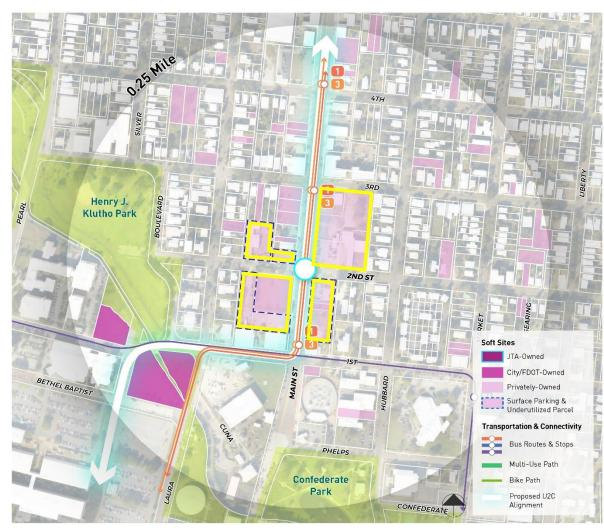
### 2<sup>nd</sup> – 8<sup>th</sup> & Main Street Stations





### **CORE NEIGHBORHOOD**

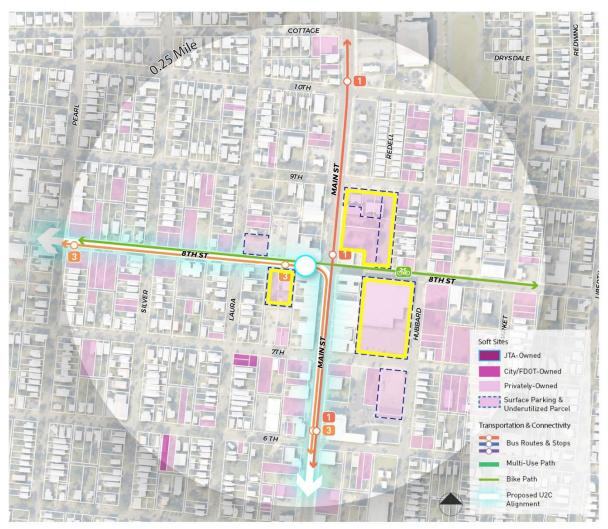
- 2<sup>nd</sup> & Main transition area between Springfield and Downtown
- Vacant + underutilized parcels
- Cluster new context-appropriate, residential development
- Reinforce area as a Gateway to Springfield



**Preliminary Soft-Site Analysis** 

### **CORE NEIGHBORHOOD**

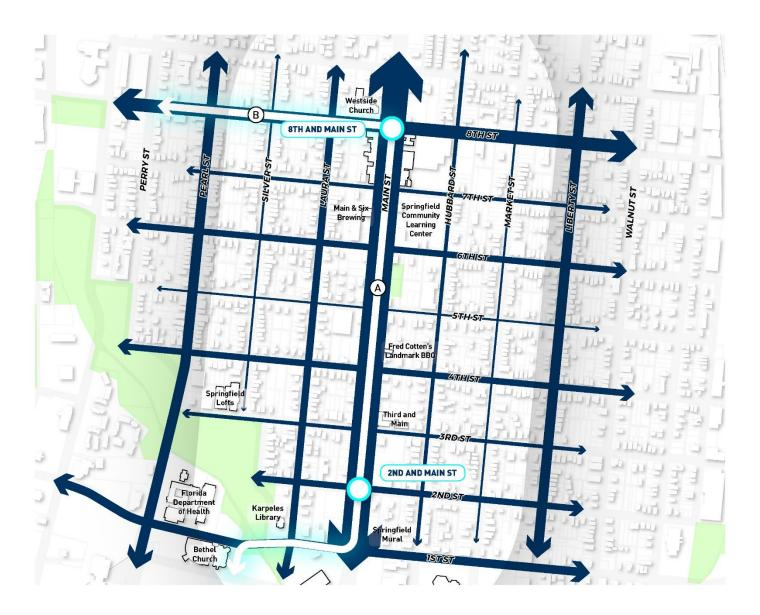
- Springfield Historic District
- Build upon the momentum of the Main St. corridor
- TOD opportunity close to station
  - Large vacant and/or underutilized parcels
  - Context-appropriate infill development
  - Multifamily residential with active ground-floor space



Preliminary Soft-Site Analysis



### 2<sup>nd</sup> - 8<sup>th</sup> & Main Stations: Circulation



#### A - Main St.

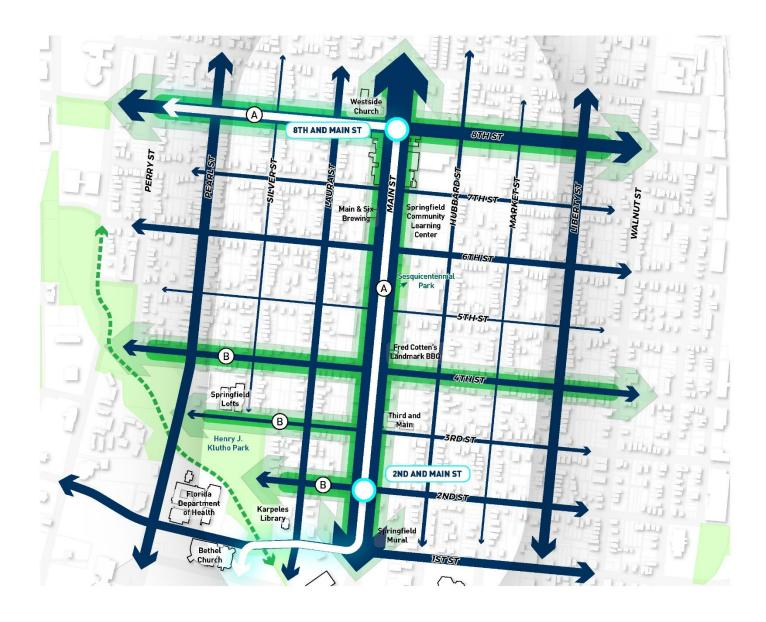
- active, pedestrian and bike friendly corridor
- street-facing commercial developments

#### **B** – 8<sup>th</sup> St.

- Connect sidewalks and integrate as an important corridor
- Link the medical complex to the core Springfield neighborhood.



### 2<sup>nd</sup> - 8<sup>th</sup> & Main Stations: Open Space Network



A - Complete streets with safe bike and micro-mobility lanes along Main & 8<sup>th</sup> St.

**B** - Walkable lateral connections from core neighborhood west to Klutho Park and Hogan's Creek

#### **LEGEND**



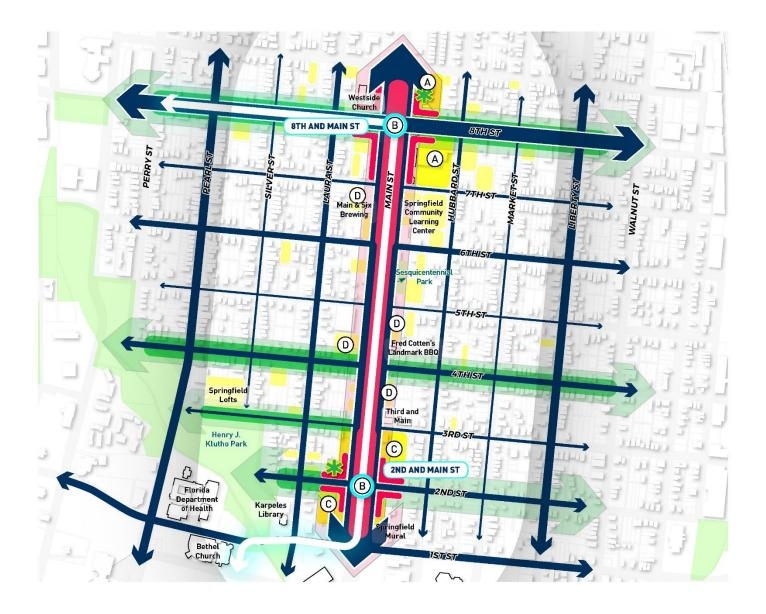
Proposed Green and Open Space



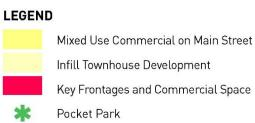
Complete Streets



### 2<sup>nd</sup> - 8<sup>th</sup> & Main Stations: TOD Framework



- A Neighborhood node at 8th & Main; contextual infill with active ground floors on vacant parcels
- **B** Cluster active store fronts + complete streets amenities around station intersections
- C Use vacant parcels at 2nd & Main for contextually sensitive infill development.
- D Encourage contextual infill development along Main St.





### Precedents: Main Street Developments



Residential Development with Commercial Ground Floor on Corner Lot: (1828 Ocean Avenue, Los Angeles, CA)




Main Street Redevelopment: (Wynwood, Miami, FL)



### Precedents: Adjacent Block Infill



Infill Townhome Developments: Sustainability Park (Denver, CO)



Affordable Infill Housing with ADA Access: (Chicago, IL)



### Precedents: Public Realm Improvements



Public Space and Mural Art: Wynwood Art District (Miami, FL)



BRT System Integrated with Neighborhood Streetscape: (Pittsburgh, PA)

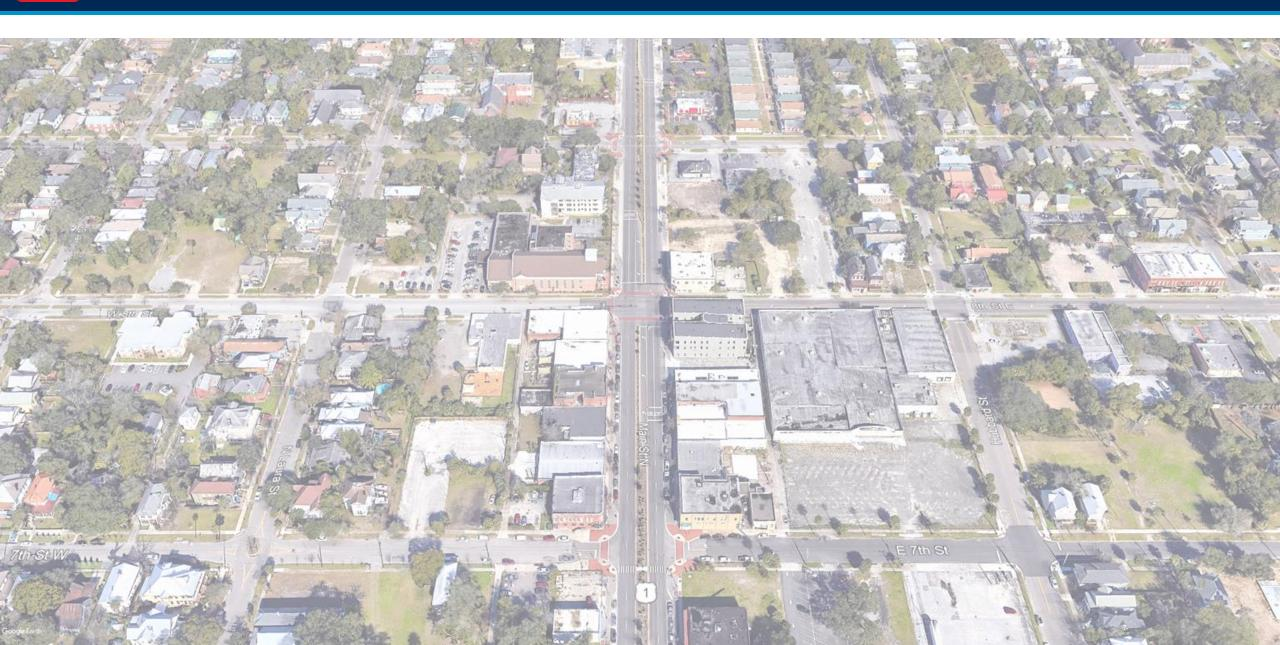
### FRAMEWORK DISCUSSION





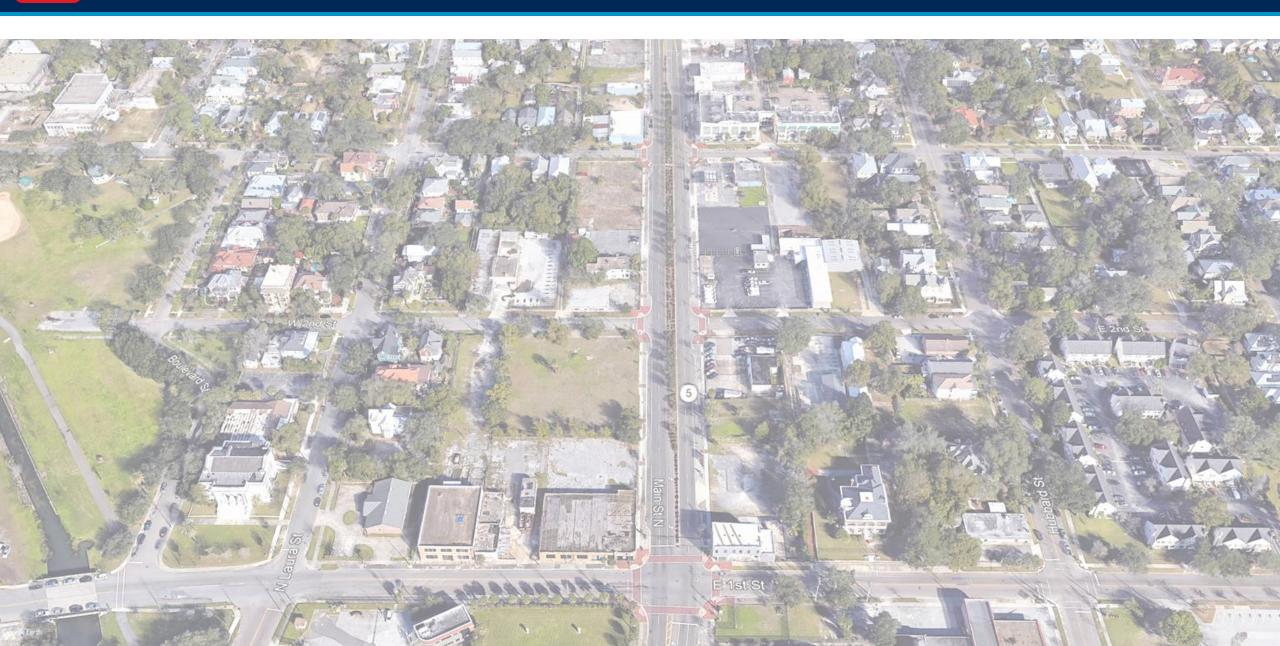


### Discussion: 8th & Main Street

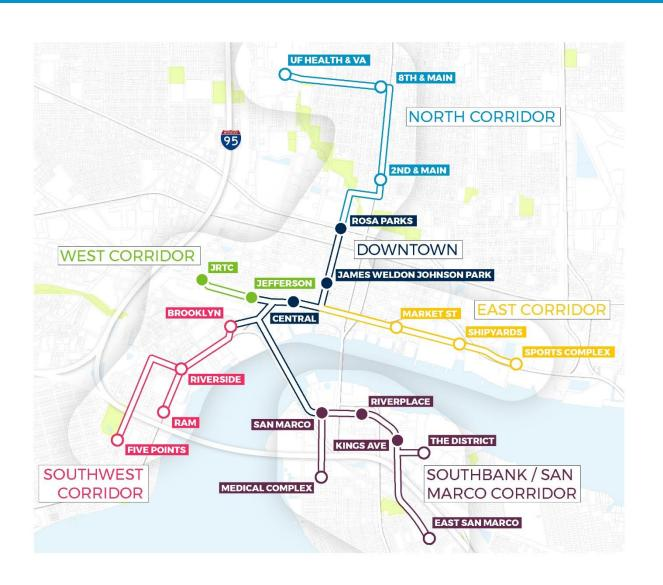




### Discussion: 2<sup>nd</sup> & Main Street




# **Next Steps**



# Public outreach meetings are being held per corridor:


- Tuesday, August 25 at 5:30 PM: Springfield Main St. (2nd - 8th Streets)
- Wednesday, August 26 at 5:30 PM: Shipyards/JRTC/Rosa Parks
- Thursday, August 27 at 5:30 PM: Kings Ave./The District and Brooklyn

## **Next Steps**



- Station Area Planning
   August October
  - Main Street (2<sup>nd</sup> 8<sup>th</sup>)
  - JRTC
  - Rosa Parks
  - Shipyards
  - Kings Ave/The District
  - Brooklyn
- Open House November 2020 (TBD)





# THANK YOU



